

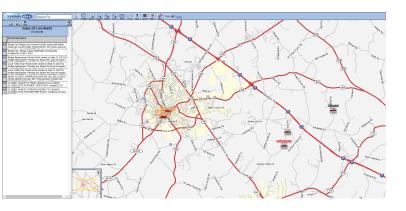
Public Works and Utility Suite for Mapping and Asset Management

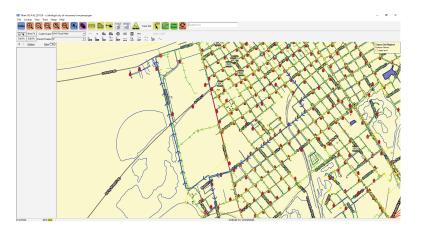


- Full GIS Toolset
- Create & Maintain GIS Data
- Water, Waste Water, Storm, Electric, Gas
- Inventory Reporting
- Lead Service Line Inventory
- Work Order Integration



Public Website for Live Event Mapping of repairs, road closures and other maintenance items.





Advanced tools for utility infrastructure management and analysis such as flow isolation and main pipe trace out tools.



Mobile Mapping Solution

User friendly, affordable and backed by world class customer support!

WTH Technology, Inc.

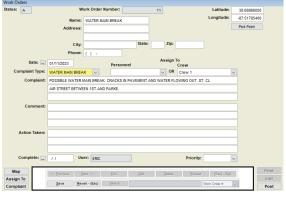
1-888-255-5984

www.wthgis.com

Smarter just got easier® UTILITYSUITE

Public Works and Utility Suite for Mapping and Asset Management

Work Orders



- Track activity by individual or crew
- Customizable data fields
- GIS Integration with lat/lon locations
- Scheduled and recurring work orders
- Flexible work order mapping tools
- Live map views of active work orders
- Mobile viewing and editing of work

Utility Billing

MPSTERS & CARTS

No. Of Cart lo. Of Pickup

Last Pay Dat

Last Bill Du

Capital Assets



- User controlled customer account master
- User defined rate tables
- Back flow tracking
- Deposit tracking

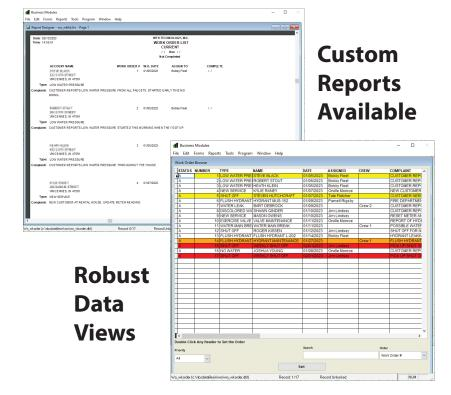
BILLING CODES

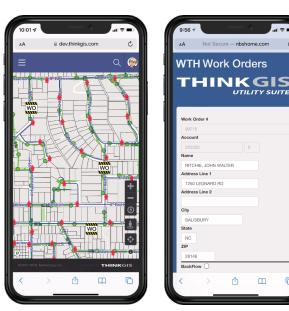
Charges

Draft: Pre Note: Account #: Saving 7 Transit #:

- Real time or batch payment processing
- Write off and final bill tracking
- Aged analysis reporting

- User control of asset master file
- Calculate depreciation
- Depreciation & Expense reports
- Tax asset reports
- Divide depreciation by departments
- Print a capital asset book
- Track in and out of service dates





Mobile tools for viewing utility asset locations, work order locations, and completing work order actions.

WTH Technology, Inc.

1-888-255-5984

www.wthgis.com